

PLANNING COMMISSION CITY OF BAY CITY

Thursday, February 09, 2023 at 5:00 PM COUNCIL CHAMBERS | 1901 5th Street

Bay City is committed to developing and enhancing the long-term prosperity, sustainability, and health of the community.

AGENDA

CALL TO ORDER

APPROVAL OF AGENDA

REGULAR ITEMS FOR DISCUSSION, CONSIDERATION AND/OR APPROVAL:

- 1. Variance ~ Discuss, consider, and/or approve a variance to Chapter 22 set back requirements at Misty Meadows Subdivision Sec 3 Lot 8 (8 Holly Lane). (Jose Vargas)
- Variance ~ Discuss, consider and/or approve a variance to Section 114-70 and Section 114-111 of the Code of Ordinance and allowing variance and permitting of new septic system installation at 1508 North Dr. (Fortenberry/Pennington).
- 3. Plat ~ Review and consider Meadow Oaks preliminary plat with secondary access road on Marguerite instead of Pearl St. (Bruce Grover)

ITEMS / COMMENTS FROM BOARD MEMBERS

PUBLIC COMMENTS

State Law prohibits any deliberation of or decisions regarding items presented in public comments. City Council may only make a statement of specific factual information given in response to the inquiry; recite an existing policy; or request staff places the item on an agenda for a subsequent meeting.

ADJOURNMENT

CERTIFICATION OF NOTICE

This is to certify that the above notice of a Special Called Meeting was posted on the front window of the City Hall of the City of Bay City, Texas on **Monday, February 6, 2023 before 5:00 p.m**.

Any questions concerning the above items, please contact Mayor Robert K. Nelson at (979) 245-2137.

AGENDA NOTICES:

Bay City Planning Commission:

The Bay City Planning Commission serves as an advisory body to City Council and the Mayor. Therefore, although the Board does not fall under the purview of the Texas Open Meetings Act, its meetings shall be open to members of the public.

Attendance by Other Elected or Appointed Officials:

It is anticipated that members of other city board, commissions and/or committees may attend the meeting in numbers that may constitute a quorum of the other city boards, commissions and/or committees. Notice is hereby given that the meeting, to the extent required by law, is also noticed as a meeting of the other boards, commissions and/or committees of the City, whose members may be in attendance. The members of the boards, commissions and/or committees may participate in discussions on the same items listed on the agenda, which occur at the meeting, but no action will be taken by such in attendance unless such item and action is specifically provided for on an agenda for that board, commission or committee subject to the Texas Open Meetings Act.

The facility is wheelchair accessible and accessible parking spaces available. Request for accommodations or interpretive services must be made 48 hours prior to the meeting. Please contact the City Secretary's Office at 979-245-5311 or email, jthompson@cityofbaycity.org for further information.

Jeanna Thompson

City Secretary

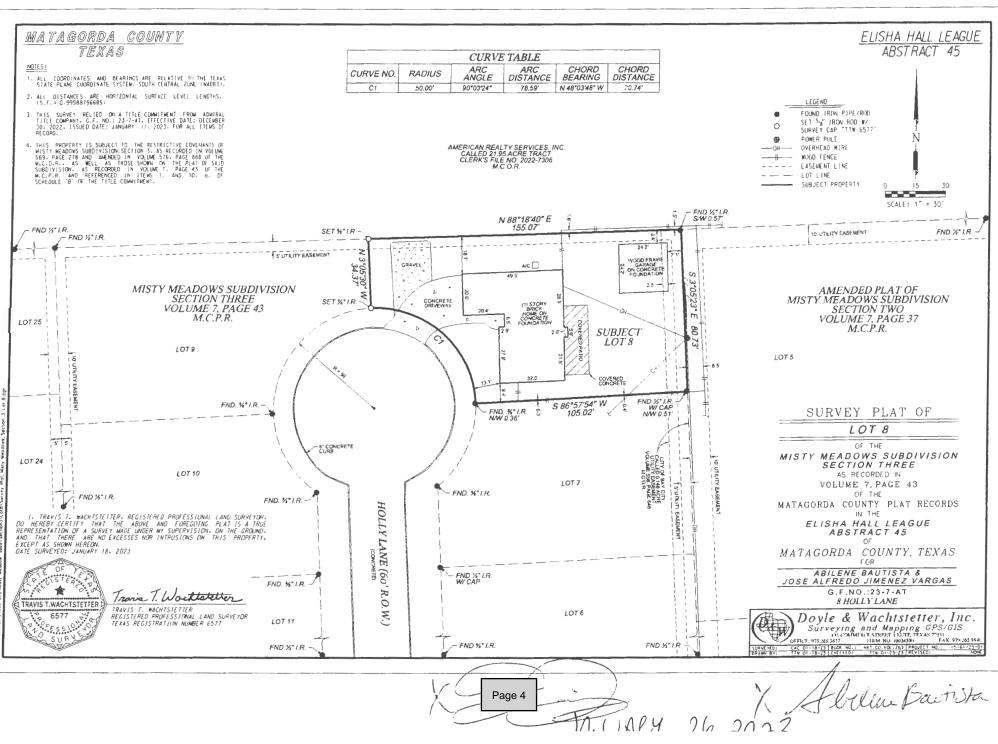


CITY OF BAY CITY VARIANCE REQUEST

1901 5th Street Bay City, TX 77414 (979) 245-5311 (979) 323-1681 fax

All requests for a variance shall be filed with the City Secretary. Each request shall be accompanied by a \$75.00 filing fee, a drawing/illustration depicting the property affected by the request, and any additional supplemental documentation that you want the Variance Committee to consider. **Incomplete requests will not be accepted.**

Date:	
Name of Requestor (please print):	o Simprez Varias
Address of Requestor: & Hally La	Phone Number: (979) - 479 - 9760
	Email Address:iosc 30037@ ychoo.com
	adoms subdivision Section three Lot 8
Section(s) of the City's Code of Ordinances from which	
Sec of the Code of Ordinances	
Sec of the Code of Ordinances	
Sec of the Code of Ordinances	
In detail, please state the reason for the request:	accorde requirement on Existing
In detail, please state the reason for the request:	feet sast back
The Variance Committee will consider variance reques	sts from the following:
 (a) Ch. 22 (Buildings and Building Regulations) (b) Ch. 46 (Flood Damage Prevention) (c) Ch. 54 (Mobile Homes, etc.) (d) Ch. 78 (Off Street Parking (Angle Parking) 	 (e) Ch. 94 (Streets, Sidewalks and Other Public Places (f) Ch. 98, Sec. 98-122 – Subdivision Streets (g) Ch. 110, Sec. 110-178 (Traffic and Vehicles (Angle Parking).
Otherwise, the Planning Commission will consider the	variance request.
Decisions of the Variance and Planning Committees si promptly reported to the requestor. All decisions may be	





gap was with time and only the six time and had any sole

CHANGE

City Hall Deposit Form

Date: 1/26/2023	
Customer Name and/or Business Name:	SE Alfreso Timenez Varens
Address (if regarding Liens):	
Deposit Category: (Please Circle One)	G/L Code: Cash Collection Code:
Liens	11-3613 155.0000
Food Truck Permits	11-3510
Taxi Cab Permits	11-3510
Other (Please Circle One)	11-3699
Variance Request Candidate Filing Fee for Election	
Open Records Request	
Payment **'	Payment Amount:
1901 5TH STREET BAY CITY, TX 77414 (979) 245-2322	
DATE : 1/26/2023 1:47 PM	\$75.00
OPER: SF TERM: 15 REC#: R00880380 75.00	
75.00	
FUND (3,00	
155.0000 MISC. GENERAL FUND JOSE ALFRADO I VARGAS 75.00	
155.0000 MISC. GENERAL FUND JOSE ALFRADO I VARGAS 75.00 11-3690 -75.00	
155.0000 MISC. GENERAL FUND JOSE ALFRADO I VARGAS 75.00 11-3690 -75.00 Paid By: JOSE ALFRADO I VARGAS CA 80.00 75.00	
155.0000 MISC. GENERAL FUND JOSE ALFRADO I VARGAS 75.00 11-3690 -75.00	



CITY OF BAY CITY VARIANCE REQUEST

1901 5th Street Bay City, TX 77414 (979) 245-5311 (979) 323-1681 fax

All requests for a variance shall be filed with the City Secretary. Each request shall be accompanied by a \$75.00 filing fee, a drawing/illustration depicting the property affected by the request, and any additional supplemental documentation that you want the Variance Committee to consider. **Incomplete requests will not be accepted.**

Date: October 19, 2022		
Name of Requestor (please print): Neil Holloway Pat	ricia Penningto	n
Address of Requestor: 2924 Avenue K	Phone Number:	979-240-4298
Bay City, TX 77414	Email Address: _	trisha@1skyconnect.net
Address of subject property:1508 North Drive	9	
Legal description of subject property: BUCKSBAYC	U PT LOT 29 2	2.0 AC
Section(s) of the City's Code of Ordinances from which	the variance is bei	ing sought:
Sec. 114-111 of the Code of Ordinances		
Sec of the Code of Ordinances		
Sec of the Code of Ordinances		
In detail, please state the reason for the request:	See Attached	
The Variance Committee will consider variance request	s from the followin	g:
(a) Ch. 22 (Buildings and Building Regulations) (b) Ch. 46 (Flood Damage Prevention)	(e) Ch. 94 (Stree	ets, Sidewalks and Other Public
(c) Ch. 54 (Mobile Homes, etc.) (d) Ch. 78 (Off Street Parking (Angle Parking)	(f) Ch. 98, Sec. 9	98-122 – Subdivision Streets 1. 110-178 (Traffic and Vehicles
Otherwise, the Planning Commission will consider the	variance request.	

Decisions of the Variance and Planning Committees shall be filed with the City Secretary's Office and promptly reported to the requestor. All decisions may be appealed to the City Council.

Requestor Signature

ITEM #2.

Neil Holloway Patricia Pennington Holloway 2924 Avenue K Bay City, TX 77414 979-240-4298 979-241-5057

City of Bay City 1901 5th Street Bay City, TX 77414

October 19, 2022

RE: Variance Request

Dear Sir or Madam,

Please find the attached request for variance for our property on North Drive in Bay City.

We have been working with the city to get sewer services since we purchased the property in May of this year. It was eventually determined that we would need pay to bore North Drive and pay a plumber to run 483 feet to our barn on the property to install a toilet and wash basin for our use while on the property.

The costs for the bore came in at \$15,000.00 and the plumber charge was \$17,500.00 plus all the permit and City charges for a total of about \$34,000.00.

We priced a septic system for an estimate of about \$ 9,000.00.

We have a very peaceful and quiet 2-acre plot (see attached) and would love to enjoy it further but find the costs of City services will keep us from a Friday Bar-B-Que or family gathering.

We would therefore request a variance for the septic system. Our acres are bordering the city/county line as noted on the attached map. We have a neighbor on the county side with Mobile Home and a septic system about 10ft from our property line. We are hopeful something can be worked out for a variance.

Thank you all for your consideration of this issue.

Sincerely,





Project Proposal

Company: City of Bay City

Name: Mr. Ozzie Martinez, Mike Burchard

Phone: 979-429-0016

Email: omartinez@cityofbaycity.org

Date: September 20, 2022

Reference: 1508 North Drive (Sewer tap)

SO# 2080

Scope

Install sewer service tap and approximately 60 LF of 6" Sch 40 PVC sewer main by bore under street to service resident. Install sewer cleanout and leave connection for resident. Restore any disturbed areas caused by BCG. Complete in place.

Price \$15,000

- Proposal is valid for 15 days from date of issuance.
- Delays not caused by Branch Construction Group will be billed at the applicable rate.
- If non-standard working hours are requested additional charges will be applied unless previously agreed on. Definition Night Work 5:30PM 7AM or Weekend Work Saturday/Sunday at applicable rate. Pricing does not include boring through rock, compensation for utility conflicts, locating services or delays not caused by Branch Construction Group. See unit pricing below for individual rates and charges.
 - Additional \$3.00/Lf will be charged for boring through rock, shale, slate, and similar materials
 - Mobilization will be billed at \$2.50/mile for boring rig setup if applicable.
 - Mobilization will be billed at \$1.50/mile for workforce mobilization if applicable

Assumptions

- Assumes that private utilities (e.g., sprinklers etc.) are marked by the customer; Branch Construction Group will use reasonable precautions but will not be responsible for damage to unmarked/incorrectly marked utilities.
- Customer responsible for all temporary/permanent fence removal/replacement.
- The job schedule must be mutually agreed upon.
- The work site will be cleaned by backhoe will NOT include pressure wash/reclaimed water, street brush, etc.



Project Proposal

- Well Point/Pump Systems not included; if necessary, incremental expense to be charged to customer.
- Branch Construction Group is not responsible for engineering drawings, city drawings, or any plans used for construction purposes. If there are errors or omissions and job cannot be completed – Branch Construction Group will receive payment for work completed.
- All work to be done during normal construction hours (M-F, 7AM-5:30PM)

Terms

Payment in full before work is performed.

Termination

- If the Client terminates this Contract after Branch Construction Group has commenced its work, the Client shall be responsible for the following:
 - The Client shall pay Branch Construction Group the Contract price of the fittings, or specialized materials once production has commenced or the items have been purchased.
 - The Client shall pay Branch Construction Group a 25% restocking fee in the event the job is cancelled for standard fittings have been ordered.
 - The Client shall reimburse Branch Construction Group for all reasonable out-of-pocket mobilization expenses incurred by Branch Construction Group (including travel and transportation costs for Branch Construction Group personnel to the job site and an hourly rate of \$95.00 for each person mobilized by Branch Construction Group if Branch Construction Group has mobilized its personnel or agents in connection with the project.
 - On certain occasions Branch Construction Group can return special or not normal size fittings. However, this will require 70% restocking fee if job cancels or pipe size changes after fittings are ordered.

Indemnification

 BRANCH CONSTRUCTION GROUP (HEREAFTER "BCG") SHALL INDEMNIFY CLIENT FOR DAMAGES ARISING OUT OF THE PERFORMANCE OF WORK, BUT ONLY TO THE EXTENT CAUSED BY THE NEGLIGENT ACTS, ERRORS OR OMMISSIONS OF BCG AND THE TOTAL LIABILITY TO CLIENT AND ANYONE CLAIMING BY, THROUGH, OR UNDER CLIENT FOR ANY COST, LOSS, LEGAL FEES, OR DAMAGES SHALL NOT EXCEED THE PERCENTAGE SHARE THAT BCG'S NEGLIGENCE BEARS TO THE TOTAL NEGLIGENCE OF CLIENT, BCG, AND ALL OTHER NEGLIGENT ENTITIES AND INDIVIDUALS.



Project Proposal

 BY WAY OF FURTHER LIMITATION, BCG SHALL NOT BE LIABLE FOR ANY INDIRECT, INCIDENTAL, SPECIAL OR CONSEQUENTIAL DAMAGES, WHETHER GROUNDED IN TORT (INCLUDING NEGLIGENCE), STRICT LIABILITY, OR CONTRACT, AND UNDER NO CIRCUMSTANCES WILL BCG'S LIABILITY EXCEED THE PROJECT PROPOSAL PRICE CLIENT PAID BCG FOR THE GOODS OR SERVICES UPON WHICH LIABILITY IS CLAIMED. ANY ACTION FOR BREACH OF CONTRACT MUST BE COMMENCED WITHIN ONE (1) YEAR AFTER THE CAUSE OF ACTION HAS ACCRUED.

Accepted by:		
Company Name:	 	
Signature:		
Name Printed:		
5.		
Date:		

PROPOSAL

J & C Plumbing Company 34776 FM 1301 RD West Columbia, Texas 77486 (979) 345-2595 Business (979) 345-3625 Fax

jcplumbing1@live.com Email

Ryan Gobert RMP# 41705 & Robert Davis RMP#17812 Texas State Board of Plumbing Examiners P.O. Box 4200 Austin. TX 78765-4200 www.tsbpe.state.tx.us

Name: Trisha Pennington	Project Name: 500 ft Water & Sewer Line with 2 grinder pumps	Date: 7/5/2022
Street: 1508	Email:	Phone #:
1509 North Drive North	trisha@lskyconnect.net	(979) 241-5057
City, State, and Zip Code	Job Location:	ATTN:
Bay City TX, 77414	1509 North Drive Bay City TX, 77414	Trisha Pennington

We hereby submit specifications and estimates for:

Work order to install A 500 ft water line, the material used will be 1inch PEX Pipe and fittings. Work order to install a 500 ft sewer line with 2 grinder pumps, the material used will be SCH 40 PVC Pipe and fittings. This price will include the Plumbing, permit, material, 2 grinder pumps, rental equipment "trencher" tax, Inspection by a City official and backfilling.

TOTAL: \$ 17,500.00

We Propose hereby to furnish material and labor – complete in accordance with above specifications, for the sum of:

Total: \$ 17,500.00

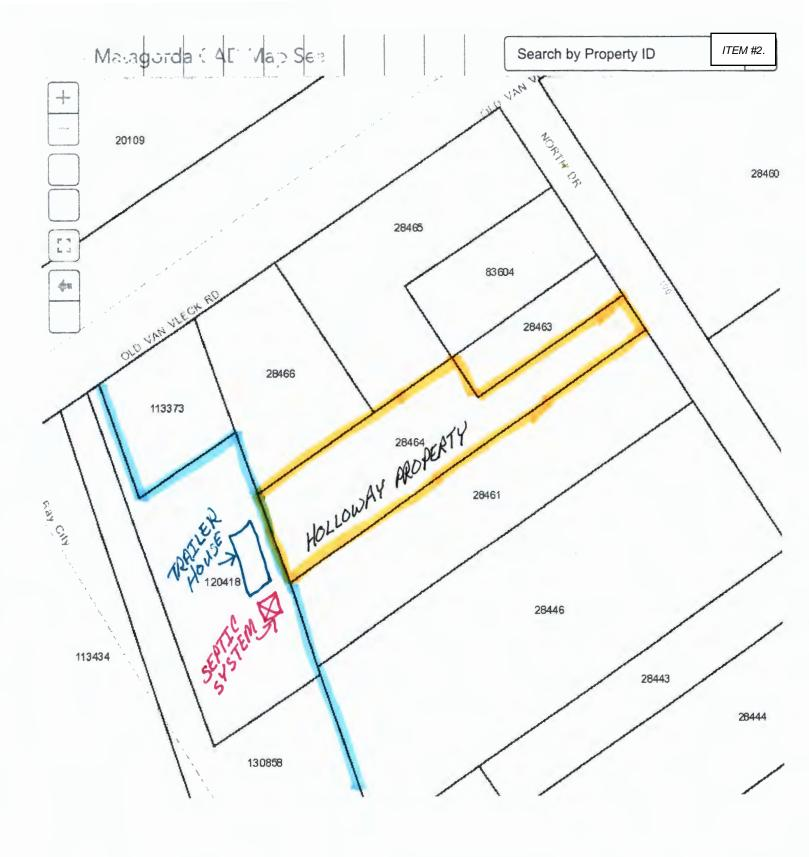
Down Payment: \$8,750.00 Final Payment: \$8,750.00

If paid with a credit card, there will be a 4% convenience fee added.

Payment to be made as follows: We will require 2 payments for this job. The first payment will be a down payment to help cover the cost of overhead. This payment of \$8,750.00 can be made on the day the work is scheduled to take place. The remaining payment of \$8,750.00 will need to be made after the work has been completed.

Acceptance of Proposal— The above prices, specifications and conditions are satisfactory and are hereby accepted. You are authorized to do the work as specified. Payment will be made as outlined above.

Authorized signature		
Note: This proposal may be withdra	wn by us if not accepted within 30 days.	
Signature	Date of Acceptance	
	Page 11	















City of Bay City

Sewer Tap Request

1217 Avenue J Bay City, Tx 77414 (979) 323-1659

	(X X			
Name	Pe. 1	Holloway		
Address	29	24 Anek		
	DAY	City TX	77414	
Phone num	nber	979-240	0-42	99 / 2450373
Address of	requested t	1600		-h De
Signature	Neil	1. Hollow	ey.	Date 6-30-22
			the first and the second	
			For Office	e Use Only
Date				Amount
Tap Size		Surcharge		Receipt Number
1	mental Request mber			Employee
NOTES		a Mass	. 00	
		Logie De	4,	
Approval	of Tap Reque	st/~ees		FOREMAN
UTIL	ITIES SUPERI	NTENDENT		PUBLIC WORKS ASST DIRECTOR/DIRECTOR



City of Bay City

Water Tap Request

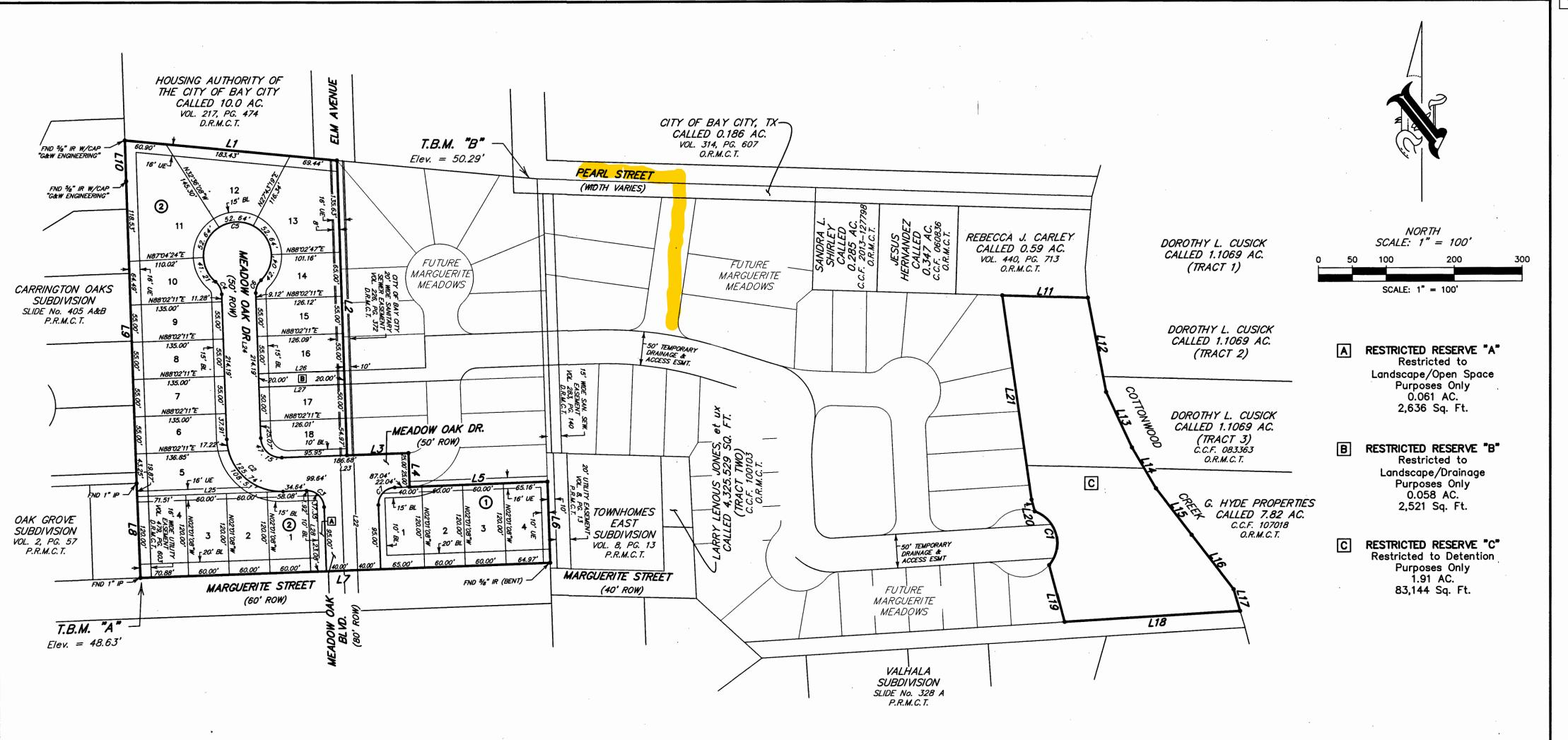
1217 Avenue J Bay City, Tx 77414 (979) 323-1659

Name	N	El HollowAu	1 PA	TRICIA POL	ninton	
Address		2924 A	TheK		1	
		Bay Go	4 7X	77414		
Phone Numb	er	979.24	0.429	8/9792	41.5057	
Address of re	quested t	ap			Commercial Residential	Irrigation
Reason for re			2 Lino			
Signature		le OP		Date	9.13.22	
	Please r	ote that all tap reques	sts are good	for 30 days after	the quote has been given	
			For Offic	e Use Only		
Date Surveye	ed		Amount		Date Quoted	
Tap Size		Water Tap Service Agreement Completed		Receipt Number	Employee	
Backflow Preven Require		YES NO		Location of tap	FRONT RE	EAR
NOTES						
Approval of 1	Гар Reque	est/Fees:				
			UTILITIES	FOREMAN		
UTILITI	ES SUPERI	NTENDENT		PUBL	IC WORKS ASST DIRECTOR	DIRECTOR



City Hall Deposit Form

Date: 10/19/22		
Customer Name and/or Business Name:	M-TENNINGTON	
Address (if regarding Liens):		
Deposit Category: (Please Circle One)	G/L Code: Ca	sh Collection Code:
Liens	11-3613	155.0000
Food Truck Permits	11-3510	
Taxi Cab Permits	11-3510	
Other (Please Circle One)	11-3699	
Candidate Filing Fee for Election Open Records Request Payment Method: (Please Circle One)	1901 5TH STREET	
Cash	BAY CITY, TX 77414 (979) 245-2322	
Money Order Credit Card	DATE : 10/19/2022 4:01 PM OPER : KS TERM : 10 REC# : R00863140	
	155.0000 MISC. GENERAL FUND HOLLOWAY- PENNINGTON 75.00 11-3699 -75.00	75.00
Customer Signature	Paid By:HOLLOWAY- PENNINGTON PC 75.00 REF:2003	
Teens Lonk	APPLIED TENDERED	75.00 75.00
City Secretary Signature	CHANGE	0.00



CURVE	RADIUS	DELTA ANGLE	ARC LENGTH	CHORD BEARING	CHORD LENGTH	TANGENT
C1	50.00'	110*36'16"	96.52'	N14°55'55"W	82.22'	72.22'
C2	55.00'	90'03'19"	86.45'	N46*59'28"W	77.82'	55.05'
C3	25.00'	90°00'00"	39.27'	N47°01'08"W	35.36'	25.00'
C4	25.00'	4811'23"	21.03'	N26°03'30"W	20.41'	11.18'
C5	50.00'	276'22'46"	241.19'	N88°02'11"E	66.67'	44.72'
C6	25.00'	48"11'23"	21.03'	N22°07'53"E	20.41	11.18'
C7	25.00'	90'00'00"	39.27'	S42*58'52"W	35.36'	25.00'

L2	S01'55'40"E	435.60'
L3	N87°58'52"E	90.73'
L4	S02*01'08"E	50.00'
L5	N87°58'52"E	203.12'
L6	S01°55'40"E	120.00'
L7	S87°58'52"W	603.93'
L8	N02°19'10"W	139.87
L9	N01°57'49"W	446.27'
L10	N01°53'53"W	60.01'
L11	S88"10'05"E	125.58'
L12	S10°55'35"E	141.71'
L13	S24°56'42"E	90.45'
L14	S3019'32"E	70.11
L15	S37°23'42"E	86.69'
L16	S37*38'35"E	101.32'
L17	S16*33'53"E	33.49'
L18	S86'30'30"W	259.23'
L19	N14°55'55"W	87.08'
L20	N14'55'55"W	18.17'
L21	N08°06'14"W	304.57'
L22	N02°01'08"W	145.00'
L23	N87°58'52"E	186.68'
L24	N01°57'49"W	270.09'
L25	N87°58'52"E	214.95'
L26	N88°02'11"E	126.05'
L27	N88°02'11"E	126.04'
L28	N02°01'08"W	119.93'

BEARING

L1 S84°35'41"E

DISTANCE

LEGEND

D.R.M.C.T. — DEED RECORDS MATAGORDA COUNTY, TEXAS
P.R.M.C.T. — PLAT RECORDS MATAGORDA COUNTY, TEXAS
PG. — PAGE

VOL. - VOLUME

FINAL PLAT MEADOW OAKS

PHASE 1 SUBDIVISION

22 LOTS, 2 BLOCKS, 3 RESERVES
BEING 7.29 ACRES IN THE
ELISHA HALL LEAGUE, ABSTRACT 45
CITY OF BAY CITY
MATAGORDA COUNTY, TEXAS
NOVEMBER 29, 2017

OWNER:

MARGUERITE MEADOW, LLC

142 CR 222

BAY CITY, TEXAS 77414

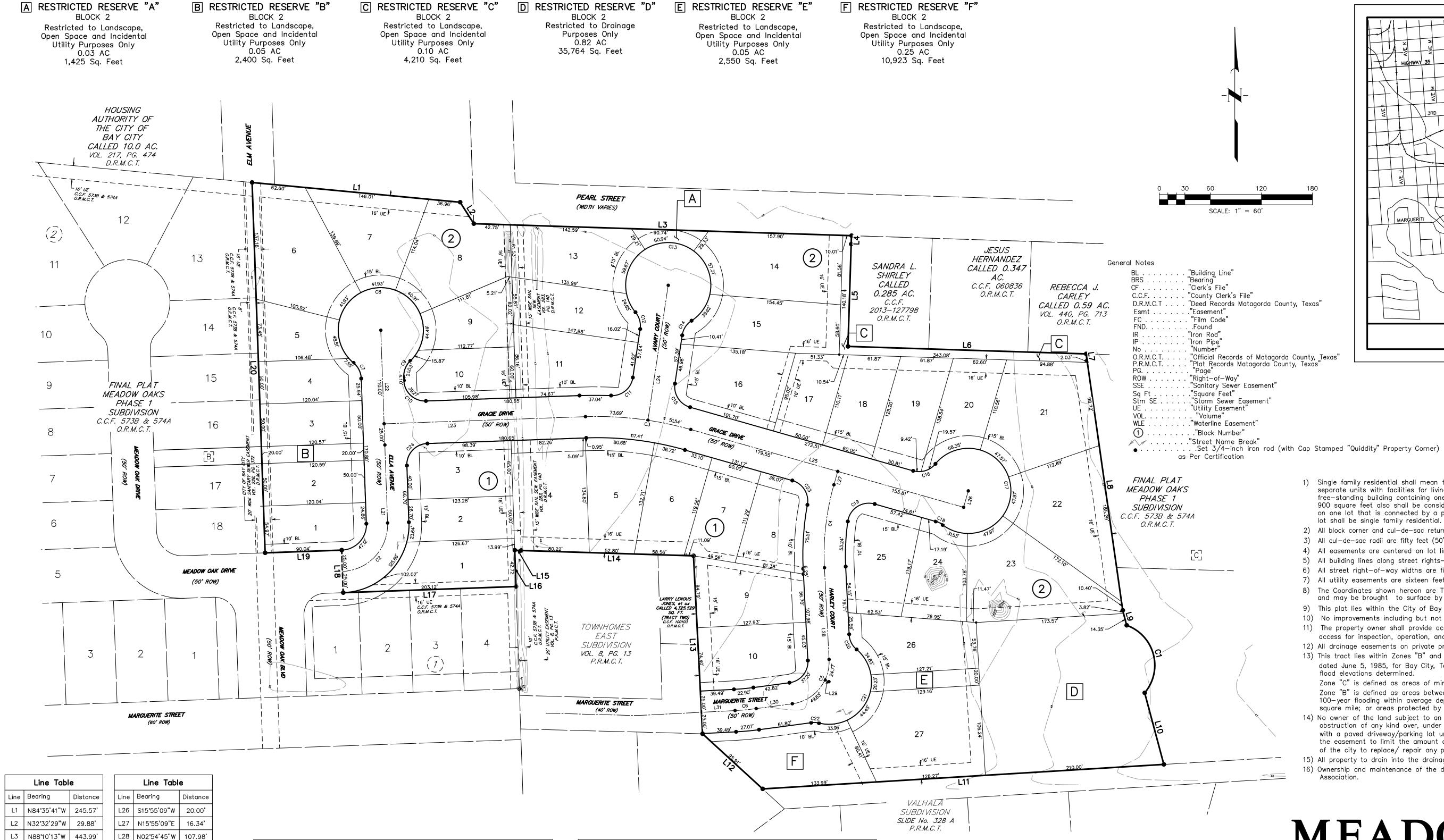
979-245-2245

ENGINEER/SURVEYOR:

JONES CARTER

Texas Board of Professional Engineers Registration No. F-439
Texas Board of Professional Land Surveying Registration No. 100461-00
6330 West Loop South, Suite 150 - Bellaire, TX 77401 - 713.777.5337

SHEET 2 OF 2



Curve Table

CURVE | RADIUS | DELTA ANGLE | ARC LENGTH | CHORD BEARING | CHORD LENGTH | TANGENT

N87°04'24"W

N31°50'26"W 33.61'

S42°58'51"W 35.36'

C22 | 25.00' | 21°09'38"

C23 | 25.00' | 84°28'50"

C24 | 25.00' | 90°00'00"

PROJECT S/TE VICINITY MAP (SCALE: 1"=1/2 MILE)	HIGHWAY 35 STH BBOWN STH	HIGHWAY 457
	PROJECT SITE	Mediowald
ZIP CODE 77414	ZIP CO	DE 77414

1) Single family residential shall mean the use of a lot with one building for and containing not more than two separate units with facilities for living, sleeping, cooking and eating therein. A lot upon which is located a free—standing building containing one dwelling unit and a detached secondary dwelling unit of not more than 900 square feet also shall be considered single family residential. A building that contains one dwelling unit on one lot that is connected by a party wall to another building containing one dwelling unit on an adjacent lot shall be single family residential.

2) All block corner and cul-de-sac return to tangent radii are twenty-five feet (25').

3) All cul-de-sac radii are fifty feet (50'), unless otherwise indicated.

4) All easements are centered on lot lines unless shown otherwise.

5) All building lines along street rights—of—way as shown on the plat. 6) All street right—of—way widths are fifty feet (50') wide unless otherwise noted.

7) All utility easements are sixteen feet (16') wide unless otherwise noted.

8) The Coordinates shown hereon are Texas South Central Zone no. 4202 State Plane Grid Coordinates (NAD83) and may be brought to surface by applying the following combined scale factor of 0.99988524

9) This plat lies within the City of Bay City full purpose jurisdiction.

10) No improvements including but not limited to buildings, fences, or landscaping shall be allowed in a drainage easement. 11) The property owner shall provide access to drainage and utility easements as may be necessary and shall not prohibit

12) All drainage easements on private property shall be maintained by the property owner or his/her assigns. 13) This tract lies within Zones "B" and "C" of the Flood Insurance Rate Map, Community—Panel No.4854550005, Suffix "C" dated June 5, 1985, for Bay City, Texas. Zone "A" is defined as Special Flood Hazard Areas inundated by 100-year

flood elevations determined. Zone "C" is defined as areas of minimal flooding.

Zone "B" is defined as areas between limits of the 100-year flood and 500-year flood; or certain areas subject to

100—year flooding within average depths of less than 1 foot or where the contributing drainage area is less than 1 square mile; or areas protected by levees from base flood.

14) No owner of the land subject to an easement may place, build or construct any permanent building, structure or obstruction of any kind over, under or upon the easement, provided that such owner may cross or cover the easement with a paved driveway/parking lot under the following conditions. The driveway shall be joined at the boundary lines of the easement to limit the amount of paving that must be removed to provide access, and there shall be no obligation of the city to replace/ repair any paving removed in the exercise of this easement.

15) All property to drain into the drainage easement only through an approved drainage structure.

16) Ownership and maintenance of the detention facilities shall be with the Meadow Oaks Subdivision Property Owners

MEADOW OAKS

PHASE 2 SUBDIVISION

BEING 11.23 ACRES IN THE ELISHA HALL LEAGUE, A-45 CITY OF BAY CITY MATAGORDA COUNTY, TEXAS

2 BLOCKS 6 RESERVES

DECEMBER 2022

OWNER: MARGUERITE MEADOW, LLC 142 CR 222 BAY CITY, TEXAS 77414 979-245-2245



50.00' 276'22'45" 241.19 S87°58'51"W 44.72' 25.00' 48'11'22" S22°04'32"W 11.18 C10 | 25.00' | 90°00'00" S47°01'09"E 25.00' 39.27 N50°16'47"E 22.31 C11 | 25.00' | 83°29'16" 36.43 33.29' C12 | 25.00' | 48°11'23" N15°33'32"W 11.18' C13 | 50.00' | 276°22'46" N81°27'51"W 44.72 241.19 C14 | 25.00' | 48°11'23" S32°37'51"W 11.18' C15 | 25.00' | 82°37'01" 21.97 36.05 S32°46'21"E 16.37 C16 | 25.00' | 66°25'19" N72**°**42'29"E C17 50.00' 267°27'41" N06°46'20"W 52.27 C18 | 25.00' | 21°02'22" 9.18 N63°33'40"W C19 | 25.00' | 97'44'20" 42.65

125.23

98.60

74.40

24.98

21.03

Curve Table

CURVE | RADIUS | DELTA ANGLE | ARC LENGTH | CHORD BEARING | CHORD LENGTH | TANGENT

N42°58'52"E

N83°03'00"W

S06°30'12"W

N39*43'01"E

S84°43'56"W

N26°06'50"W

124.72

24.98

20.41

55.00' 90'00'01"

| 400.00' | 17°56'17"

300.00' 18*49'53"

50.00' 85"15'32"

300.00' 4'46'17"

25.00' 48'11'23"

C20 | 25.00' | 46°30'53" | 20.30'

4.64 S57°02'59"W 28.63 S26°10'11"E 19.74 10.74

55.00

63.13

49.75

46.02

12.50'

11.18'

K:\14806\14806—0005—00 Meadow Oaks Phase II Paving & Platting\2 Design Phase\Planning\Plat_Meadow Oaks Phase Sec 2.dwg Dec 22,2022 — 2:53pm mh1

L4 N01°49'47"E 10.00

L5 | N01°48'04"E | 120.18'

L6 | N88*11'56"W | 280.01'

L8 | S08°06'14"E | 296.45

L10 N14°55'55"W 87.08'

L11 | N86°30'29"E | 472.26

L13 | S02°52'55"E | 209.46

L14 | S88°13'14"E | 202.67

L16 N01°56'23"W 42.72'

L17 N87°58'52"E 203.12'

L18 | S02°01'10"E | 50.00'

L19 N87°58'52"E 90.04'

L20 S02°01'08"E 435.60'

| L21 | S02°01'09"E | 91.70'

L22 | S02°01'09"E | 135.00'

| L23 | S87°58'51"W | 236.69'

| L24 | S08°32'09"W | 160.58

L25 N74°04'51"W 333.36'

L9 S14°55'55"E

L12 | S47°27'51"E |

L15 | S88°14'20"E |

S08°06'14"E 8.12'

L29 N64°31'37"W 5.00'

L30 S82°20'47"W 42.82'

L31 S87°07'05"W 39.49'

4.67'

22.70

25.00'